



island, your satisfaction is guaranteed.

If you have ever wanted to round a whole island on a bike, then this route is

just as made for you. It will especially please recreational MTB riders or families

with children on MTB or trekking bikes. The trail with a few shorter, slighter as-cents rounds up the whole island of Vir and gives a nice view of all of its natural

beauties. Passing by sandy beaches, macadam roads with panoramic view and

a cross-cut view of the difference of the north and south part of the island, all

make this ride very attractive. If we add up a fact that you can see the south part

of the island of Pag and the Zadar Archipelago from the highest point of the Vir

1 2 3 4 5 6 7 8 9 10 11 12 13 14 15

Length

Physical Difficult

Vir

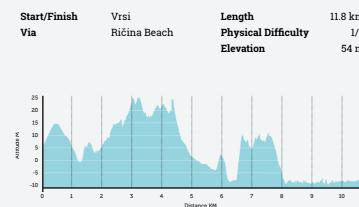
16.4 km 🛏

1/3 🔳

188 m 🔺

T&F 08

An easy trail with almost undetectable altitude difference intended for recreational riders of basic fitness or families with children on MTB or trekking bikes. The trail starts from the settlement Vrsi which is located above the Nin lagoon and gives a nice view of the Velebit Mountain range and the old town of Nin. Passing along numerous local beaches in the shadow of the pine forests will make you stop for a while. If not to refresh in the clear sea, then at least to take photos of these unique motives.





Ražanac 1

This circular trail is physically undemanding and is intended primarily for MTB riders who are looking for technically moderate terrain. Start from Ražanac, a small locality with a beautiful view of the Velebit mountain and National Park Paklenica, brings you a mild ascent towards Ljubački bay. Trail continues through typical mediterranean vegetation and fields, with short ascents and descents, and ends with the view of the church towers by the sea in Ražanac.

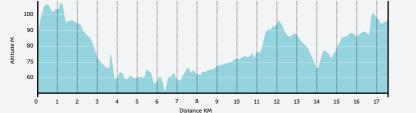
	Star Via	t/Fini	sh	Rade	anac ovin - bački s	tanov	i	-	cal Diff nical Dif	•			
	150 125												
Altitude M	100	00 75 50											
	75							γ	<u></u>				
	50												
	25			14~···									
	0												
	(ō	2,5	5	7,5	10	12,5	15	17,5	20	22,5	25	27,5

T&F 05

Zadar

After you had an opportunity to explore the historical and cultural values and the beauty of Zadar city you can take a break from the urban environment by visiting a nearby Musapstan park forest which is a perfect place to enjoy biking with a whole family. Local wide macadam roads through fields and olive plants is undemanding for biking and for sure it will be enjoyable riding experience for all.

Start/Finish	Zadar	Length	17.6 km 🗭
Via	Musapstan Park	Physical Difficulty	1/3
	Forest	Elevation	95 m 🔺









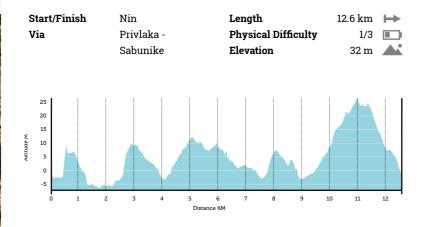
Did you know?

Town of Nin is the oldest Croatian royal town, over 3000 years old. Nin was the Town of Nin is the oldest Croatian royal town, over 3000 years old. Nin was the first historical, administrative, religious and cultural center of Croatia, where Croatian state was established. Its history is turbulent, it was destroyed and raised again several times, and in Roman times this town lived in prosperity. Situated in a hidden bay the charming surroundings of Nin and the town itself are the place for recreative riders and families where undemanding terrain, tourist resorts, beaches and numerous facilities allow the royal treatment to cyclists who want to explore the history and enjoy the benefits of tourist offer.

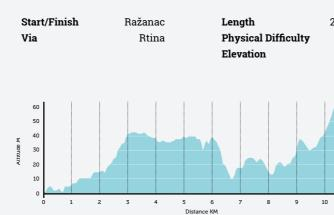


Nin 1

This beautiful easy route, ideal for families with children, will lead you from the small town of Nin towards Privlaka, a flat peninsula surrounded by the sea and nice sandy beaches. An evening ride might be ideal for sightseeing because people say that the sunsets here are unforgettable. The route is laid-down, it won't tire you out and will give you magnificent views to all sides of the world. You can also take this opportunity to take a swim in a low and warm sea.



Ražanac is a very nice small place with magnificent views of the National Park Paklenica and Velebit mountain. Route, intended for recreational MTB or trek riders and families with children, takes you on macadam road towards Rtina village, where it connects to the main road to the island of Pag. The road slightly ascends towards the fortress Kaštelina from where you can see the parts of the old town of Nin, its towers and church towers. During the stay in Ražanac, you can also explore other ways of recreation, such as rafting, hiking, free climbing or bungee jumping.









11.8 km 🛏 1/3 🔳 54 m 🔺







Ražanac

25.1 km 🛏 1/3 🔳 163 m 🔺



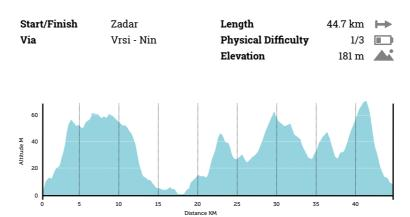




Road 03*

Zadar 1

This route leads north from Zadar through Petrčane to Nin, the capital of many Croatian rulers, and continues through the fields of Zadar hinterland. It is intended for culture and history lovers who are looking for an easier ride with many historical sights which they can closely explore. Make sure to visit Zadar's unique worldwide projects - Greeting to the Sun and Sea organ.



Road 04*

A stay on the island Vir, which is connected by a bridge with the mainland and Zadar hinterland, is ideal for visiting Nin – a small city located in a breathtaking sand lagoon. The route taking you from Vir through Privlaka and Nin to Zadar is simple and undemanding, circular and without steep ascents, and can be conveyed in no more than an hour and half. Bear in mind that the road is open for traffic, so you can not be careful enough.



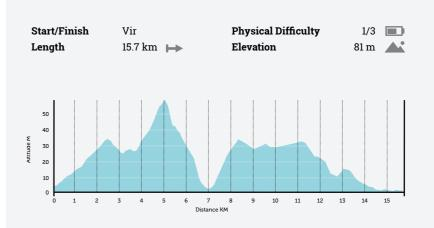


Road 16*

Vir

Vir 2

The island of Vir is a perfect destination for a family holiday. The tourist cycling route along the Vir archipelago will enchant you with its sand and pebble beaches situated next to pine woods, with a crystal clear sea and a magnificent view of Pag and Velebit. This easy cycling route can also be used as an addition to another route in the immediate vicinity of the royal town of Nin.



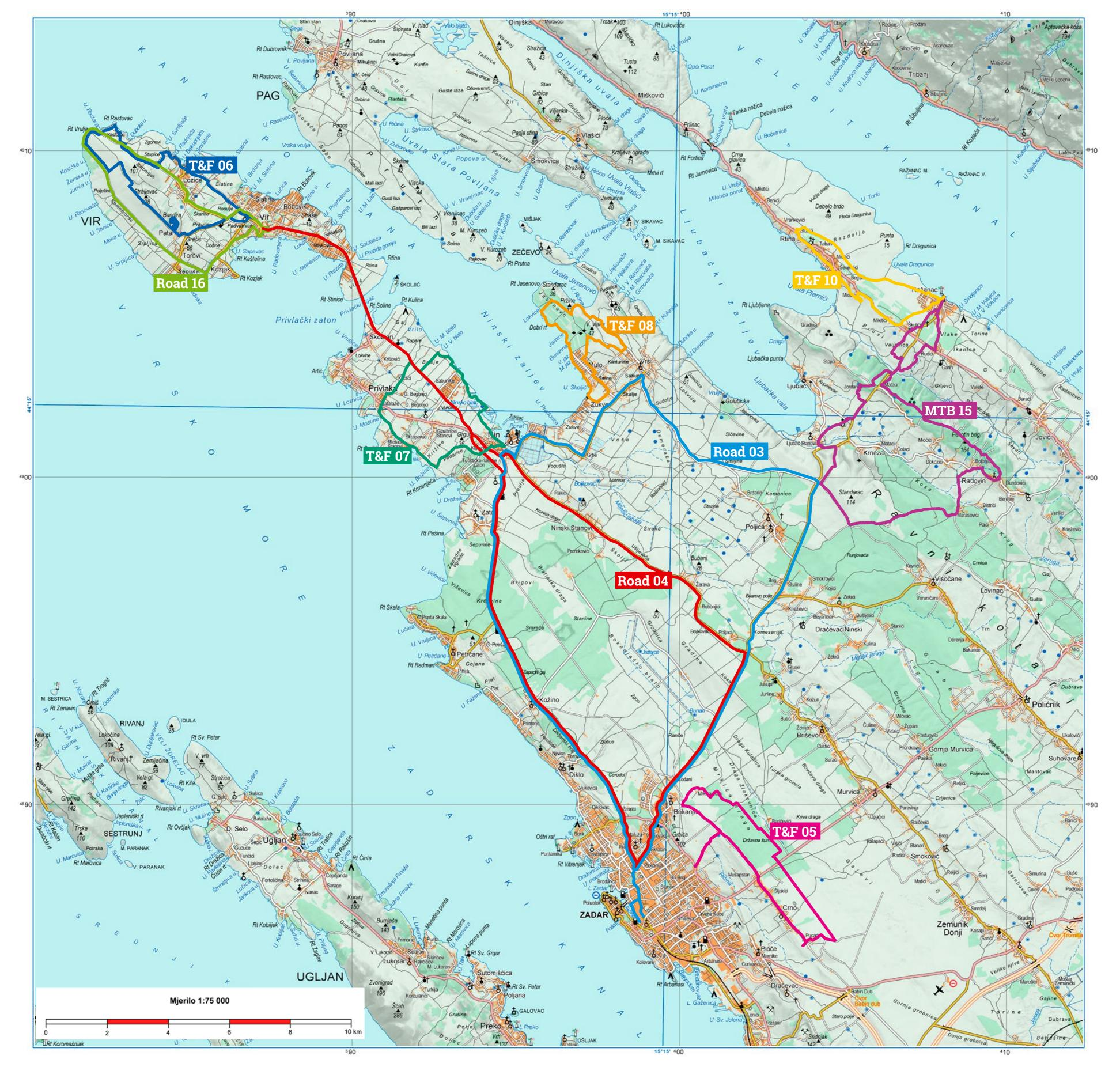




















Legend

-	
	Motorway
Ĭ	Bridge/overpass
	Major Roads
	Minor Roads
	Gas Station
×	Airport
$\Theta \Theta$	Border Crossing
	Border Crossing Populated area
⊖ ⊖ ■ ⊾	-

*	Archeological site
\$ \$	Church, Chapel
†	Cemetery
\otimes	Sports ground
Å	Camp site
*	Mine, Excavation
1624	Peak
۲	Cave
•	Pit
	Watercourse



Disclaimer This map and accompanying information is intended solely to assist bicyclists in their selection of routes to ride on through-out Zadar Region. This information does not designate formal bikeways, so Zadar region Tourist Board (ZTB) does not guar-antee the stability, condition or fitness of any of the listed

routes. ZTB disclaims responsibility and shall not be answer-able or held accountable in any matter for loss, damage or injury that may be suffered along any route marked as Zadar Bike Magic. Use at your own risk.



Spring Sinking river mouth Lake Marsh area Puddle, Well, Tank Lighthouse Meadow, Orchard Forrest

Izrada karte: Sveučilište u Zagrebu - Geodetski fakultet -Katedra za kartografiju, 2019. Autor: pró. dr. sc. Stanislav Frangeš, Suradnik: izv. prof. dr. sc. Robert Župan